


## CAWSTON COMMUNITY CEMETERY CAWSTON, BRITISH COLUMBIA CANADA

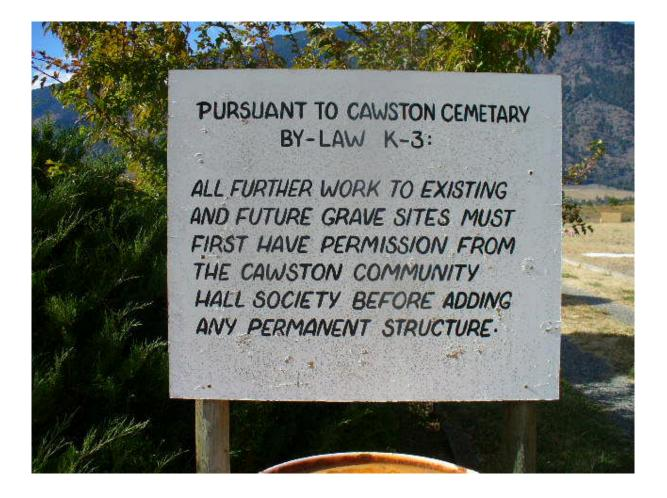




Cawston is a small community in the south Similkameen Valley (Okanagan-Boundary) which was first settled in 1800. It was named after a pioneer rancher and magistrate, R. L. Cawston. It is near an old Hudson's Bay Company store. The current population is approximately 900. Cawston is located on Highway #3 (Crowsnest Highway), approximately 8 km southeast of Keremeos and west of the blinking light.

The cemetery is located off Highway 3, turn east at the blinking light on to Coulthard Ave and go 2 blocks crossing Ferko Road and just up the hill on your right is the cemetery set back a ways from the road.

There is parking off the road in front ot the cemetery. A road does go through the cemetery but it is not a big cemetery and easy to walk. As is usual in this semi-arid area there is no grass and instead coloured rocks have been used on the graves. Wear enclosed shoes as there are small cacti in this cemetery.



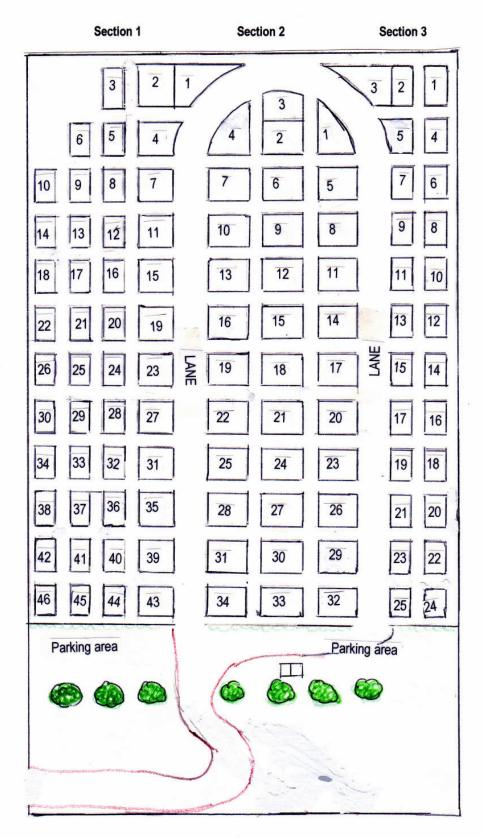
For further information about this cemetery contact: The Cawston Community Hall Society phone: 250-499-2562 2119 Main Street Cawston, BC V0X 1C1

When asking the cemetery caretaker or writing to the Cawston Community Hall Society about a grave site use the lot designation (see plot map below). The larger plots have 8 spaces and the smaller 4. The usual, but not always, order is

<u> </u>	BCD	
Ε	FGH	

ABCD The Cawston family plot is Section 1, lot 2. The Carleton family area is Section 3, lot 27.

If you are walking the cemetery on your own, use the row and stone numbers.



## Cawston Community Cemetery Cawston, British Columbia

**Coulthard Ave**